Disclaimer

For the purposes of this presentation, some of the application plans may have been cropped to enable a clearer display of detailed areas of the proposed development.

Further information regarding planning applications, including the original plans, can be viewed at:

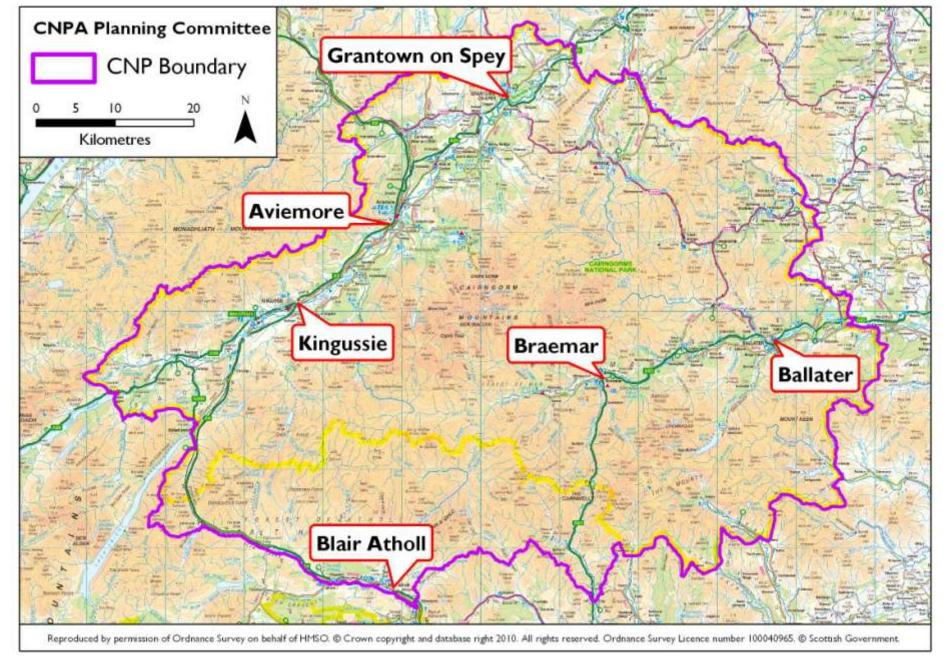
Aberdeenshire Council: www.aberdeenshire.gov.uk/planning/apps

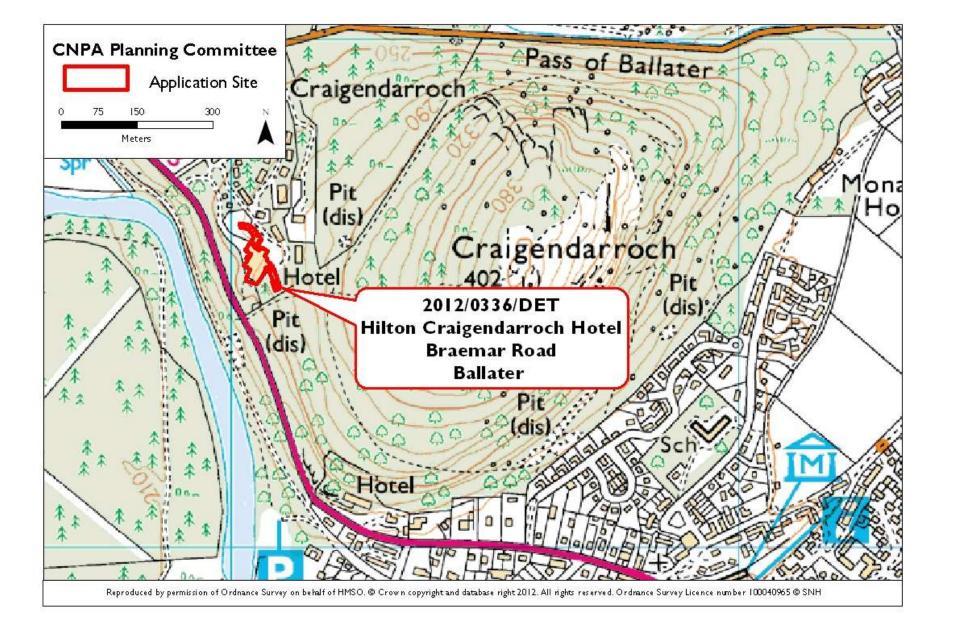
Angus Council: http://planning.angus.gov.uk/PublicAccess/tdc/tdc home.aspx

Highland Council: http://wam.highland.gov.uk/wam/

Moray Council: http://public.moray.gov.uk/eplanning/search.do?action=simple

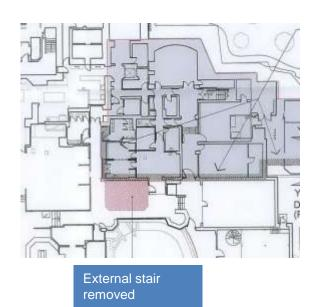
Perth & Kinross Council: http://193.63.61.22/publicaccess/tdc/DcApplication/application_searchform.aspx






Applicant(s): Hilton Grand Vacations

Proposal: Alterations to rear of hotel including formation of stair tower and addition of windows

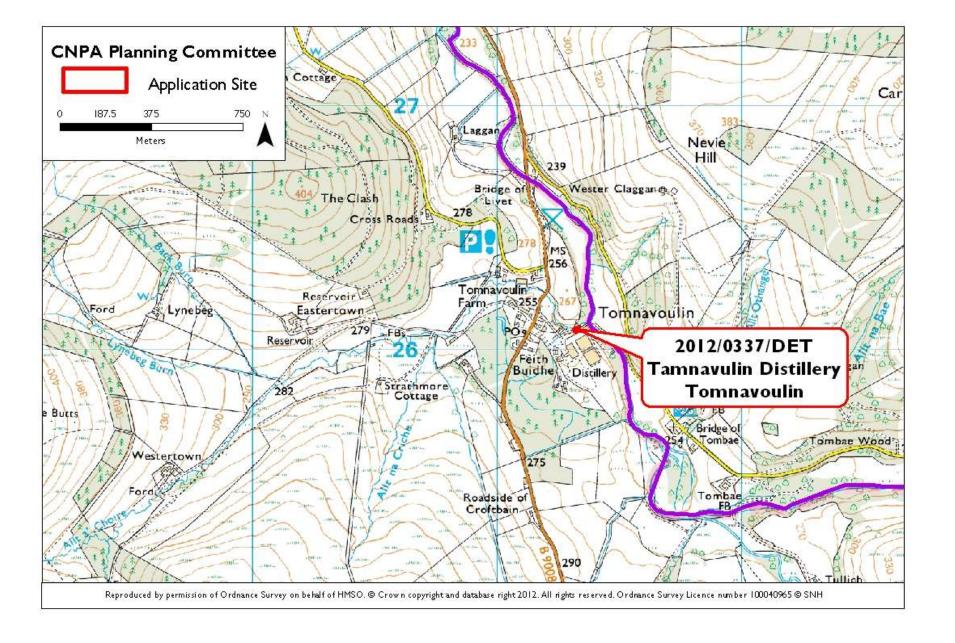




- •Site is Craigendarroch Hotel, Ballater
- •Proposals involve removal of stair tower and addition of velux windows, stairs will be provided within the building
- •These are minor alterations to assist the running of an existing business, not considered to raise issues of significance to the aims of the Park

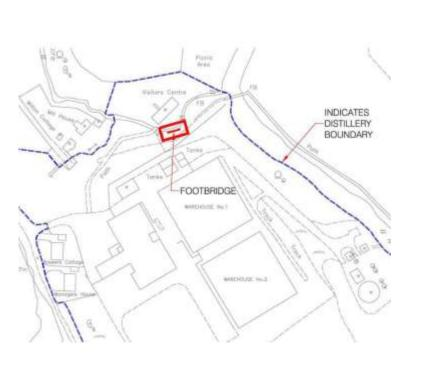
View Planning Application

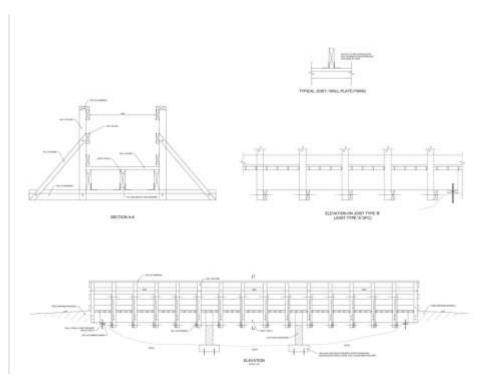
RECOMMENDATION: NO CALL-IN



Applicant(s): Mr David Doig, Whyte and Mackay

Proposal: Replacement footbridge



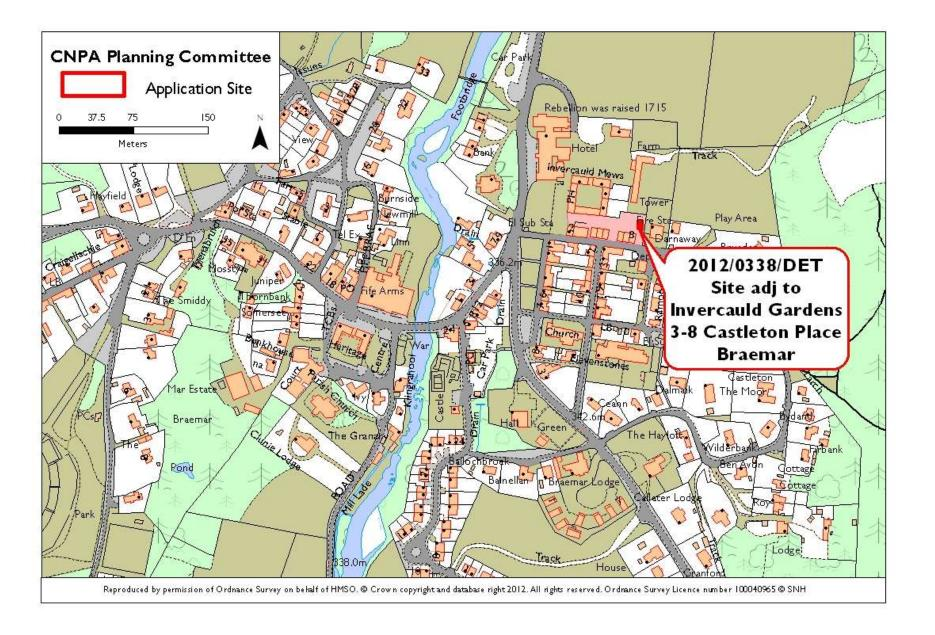


- •Proposal is for the replacement of a small footbridge within the grounds of the Tomnavoulin Distillery
- •Bridge designed in timber and is located between visitor centre and distillery warehousing
- •Applicant has had pre-application discussions with Moray Council
- •The bridge is part of a core path
- •The replacement of this small bridge is not considered to raise issues of general significance and is not recommended for call-in, however comments are suggested.

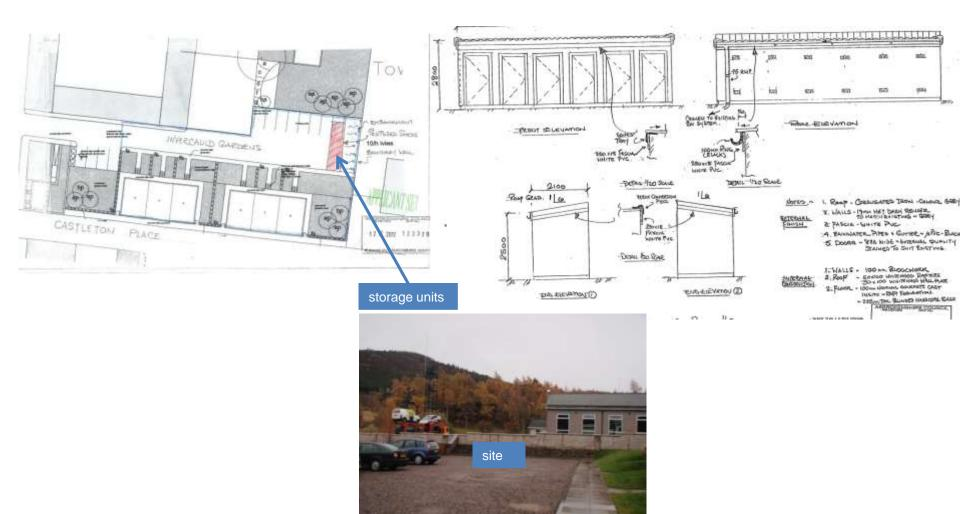
RECOMMENDATION: NO CALL-IN

SUGGESTED COMMENT: In recognition of the core path and if possible an alternative route should be provided for walkers during the replacement of the bridge.

View Planning Application



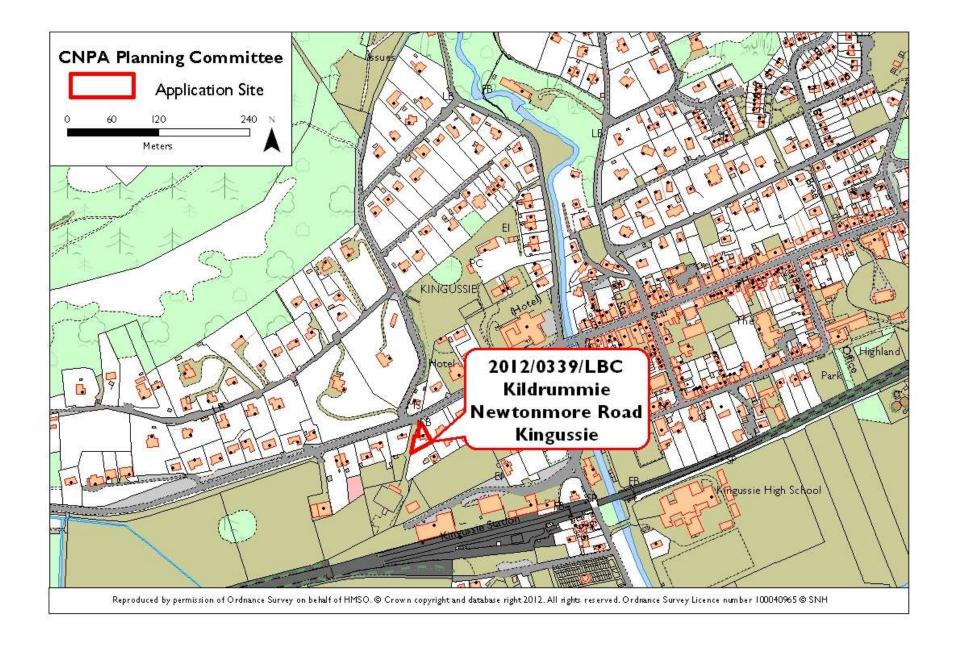
Applicant(s): Castlehill Housing Association Proposal: Erection of 6 No storage units



- •Proposal for erection of 6 storage units
- •Site located at Invercauld Gardens Braemar at current housing development site
- •The units are intended for the future occupants of the six affordable units seen on plan that have recently been completed
- •The application for the overall site was dealt with by the CNPA. However, this very minor proposal for storage units is not

considered to raise issues of significance. **RECOMMENDATION: NO CALL-IN**

View Planning Application



Applicant(s): Mr Martin Forster

Proposal: Renovation of building including demolition of lean-to extension & erection of new extension & removal of garage





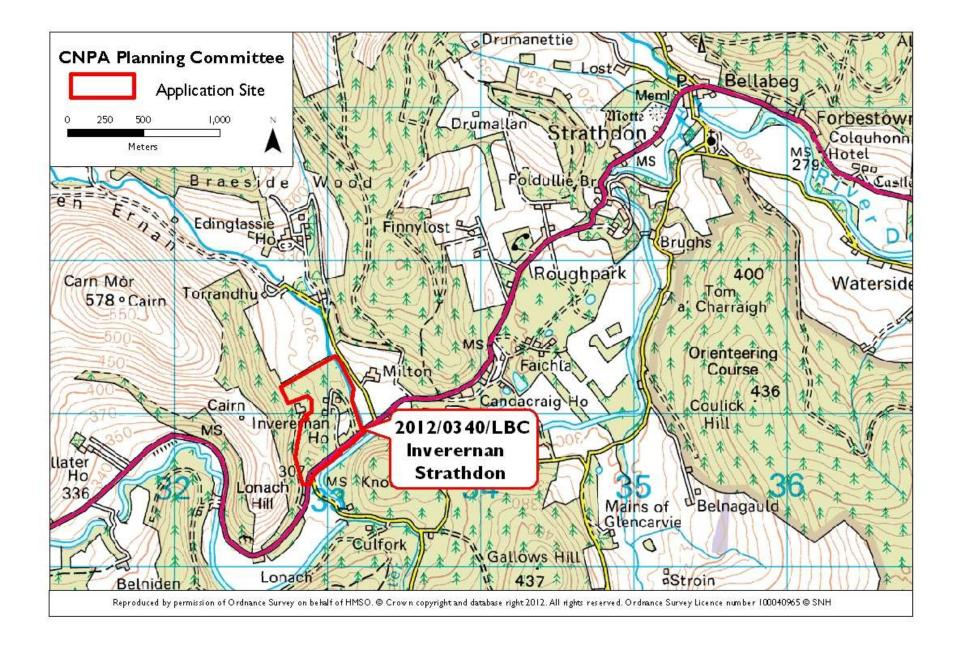






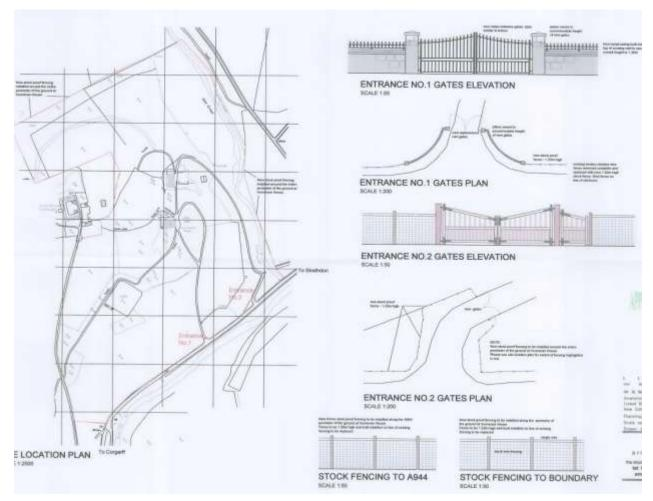


- •Proposal is listed building consent (see 345 on this presentation for planning application) for renovation of listed building with replacement rear extension and removal of garage
- •While recognising that the building is listed the alterations retain the existing form and materials of the building and the renovation works are welcomed in principle
- •Existing material will be repaired, rear extension to be larch with steel corrugated profile roof
- •The proposal is not considered to raise issues of general significance and no call-in is recommended.

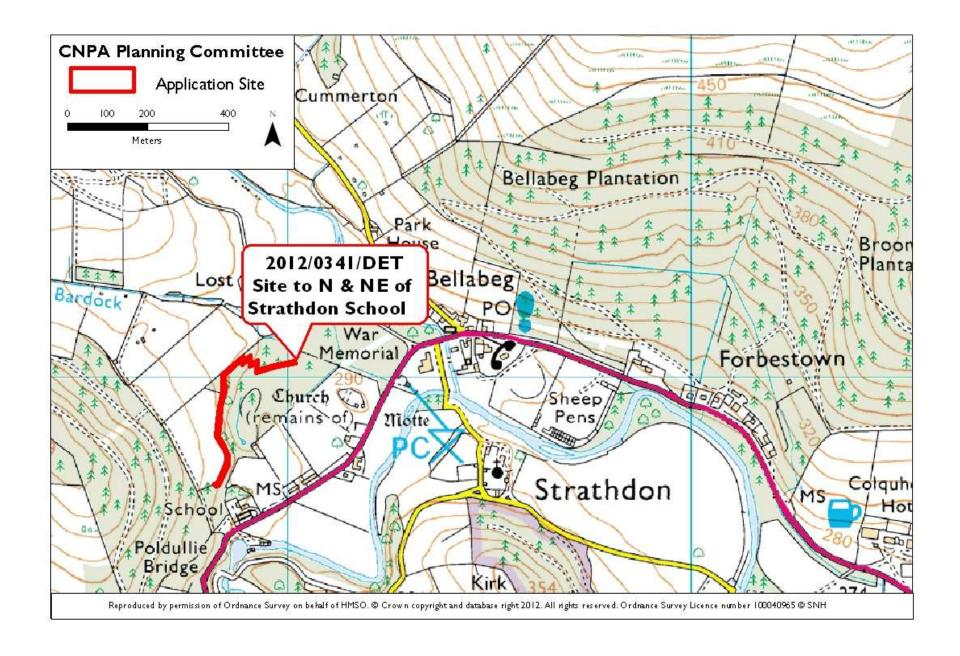


Applicant(s): Mrs Sandra Dawson

Proposal: Erection of gates and boundary fencing



- •This application seeks listed building consent (see 350 on this list for detailed planning permission) for replacement entrance gates at two points at Inverarnan off the A944 in Strathdon
- •The proposal also involves replacement stock proof fencing around the perimeter of the grounds.
- •While recognising the listed status of the property the proposals are purely to replace existing features
- •The proposal is not considered to raise issues of general significance for the aims of the Park









4. Path on top side of windblow



Photos showing line of path

- •Proposal is for 500m long loop path off existing core path UDO3 path at Bellabeg, Strathdon
- •Path to be all abilities through forest area that has been part felled
- •The proposed path represents a small addition to the local path network
- •Proposal not considered to raise issues of general significance

RECOMMENDATION: NO CALL-IN

View Planning Application